
# **SIRIUS PRO Powered by MAVinci**



## **Aerial Mapping System**





- High accuracy aerial mapping using GNSS RTK
- No need to spend time on collecting Ground Control Points
- Get high accuracy in areas that cannot be accessed
- Full post processing and evaluation software

### **SIRIUS PRO** Aerial Mapping System

#### **SIRIUS PRO Aerial Mapping System.**

#### High accuracy without ground control

The Sirius Pro delivers highly accurate aerial mapping results using GNSS-RTK. Achieving 5cm accuracy without Ground Control Points (GCP) means an increase in productivity when compared to other solutions.

In the traditional approach, placing GCPs and measuring them adds a significant amount of extra time and cost to the project; the time dealing with GCPs can be more than 50% of the whole project time. On projects where the ground area access was impossible or extremely limited, providing high accuracy mapping was a serious problem. Without enough GCPs it was hard to match the accuracy requirements set by your customer – rendering projects uneconomical.

Instead of GCPs, Sirius PRO uses GNSS RTK in combination with precision timing technology to determine the exact location for each of the positions at which a photo is taken. This precise positioning technology allows the image locations to be used as the equivalent of GCPs.



#### **Work in mountainous areas**

Flight plan automatically adapts to an elevation model



### Cover areas that require more than one flight

Save up to 30% flight time for large UAS missions: Flight plan splits up automatically and rejoins for post processing



#### Simple hand launch

The UAS is directly launched by hand, no catapult etc. is necessary



### Land in areas where automatic landing is impossible

If obstacles or the dimensions of the landing area prevent automatic landing, the operator can easily land autopilot assisted. The UAS is stabilized by the autopilot and manually controlled by simple up/down, left/right commands



#### Wind

The UAS is fully operational with wind of up to 50 km/h (approx. 7Bft) with gusts up to 65 km/h (approx. 8Bft)



#### Rain

Use the UAS even in rain.



#### **Temperature**


Operate the system in hot or cold outside temperatures from -20°C to +45°C



#### Light

High quality camera performs exceptionally well under low light conditions





- 1 Folding propeller (protection for landing)
- Single battery powered UAS
- 3 Calibrated camera with large sensor
- MAVinci autopilot
- 5 Flashing lights below the wings
- 6 Detachable tail rudders
- Special long life actuator

- 8 Adaptive active cooling of autopilot electronics
- 9 Security switch for engine control
- 10 Extremely lightweight foam material
- White color prevents overheating
- Access to camera storage card
- Electric brushless motor
- GNSS Antenna

#### **Auto Pilot and Assisted Flying**

The auto pilot enables the Unmanned Aerial System (UAS) to fly autonomously. It steers the UAS during launch, flight and landing.

The assisted mode allows simple left/right, up/down commands supported by the auto pilot. This unique feature allows even unexperienced pilots to safely steer and land the plane manually.

#### **KIT COMPONENTS**

- SIRIUS PRO
- Ground station with remote control
- Camera kit
- Accessories kit
- Transport Box
- Software Suite





#### **SPECIFICATIONS**

Test Data Accuracy	GSD	X/Y	Z
Agricultural Area 1	1.6cm	2.4cm	3.1 cm
Stone Pit	2-3cm	4.4cm	0.8cm
Agricultural Area 2	3.5cm	5.1cm	3.2cm
Agricultural Area 3	10cm	7.2cm	8.6cm

#### Airframe

Material Elapor Wingspan 163cm 120cm Length

Take Off Weight 2,7 kg (with 550g payload) Flight time 55 min (with 550g payload and one battery)

Speed over ground 65 km/h

### **GNSS Component**

Number of Channels 226 Universal Channels GPS L1 C/A, L2C, L2 P(Y), Signals Tracked GLONASS L1/L2, Galileo E1

Accuracy RTK (Kinematic)

Horizontal 10mm + 1.0ppm x baseline Vertical 5mm + 1.0ppm x baseline

For more specification information: www.topconpositioning.com/sirius-pro

#### **WORKFLOW**

# **SIRIUS PRO Project Workflow**The Sirius Pro comes with all software for a complete workflow.


#### **Flight Planning**

Plan the flight by using the Desktop flight planning software. The flight starts after the flight plan is transferred to the UAS.



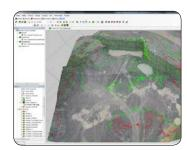
#### **Image Acquisition**

During the flight the controller software ensures that the UAS autonomously follows the track that was planned before takeoff. The onboard camera captures images automatically and these are stored on the UAS.



#### **Post Processing**

After the flight single pictures are post processed into orthophotos and DEMs. These can then be easily analysed using ImageMaster software.





7400 National Drive • Livermore • CA 94550 (925) 245-8300

Specifications subject to change without notice. ©2014 Topcon Corporation All rights reserved. P/N: 7010-2157 Rev. A TF 5/14

The Bluetooth® word mark and logos are registered trademarks owned by Bluetooth SIG, Inc. and any use of such marks by Topcon is under license. Other trademarks and trade names are those of their respective owners

Your local Authorized Topcon dealer is: